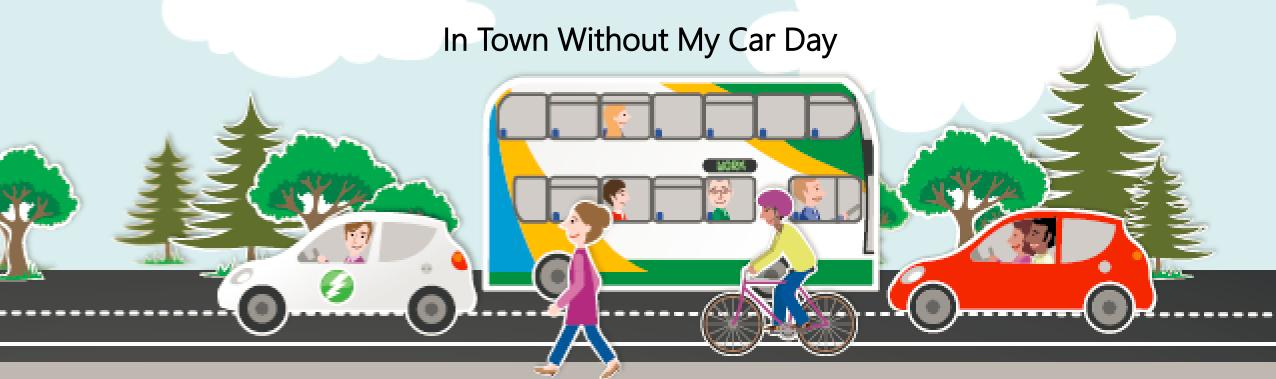


# Getalout Sato B in Aberdeen City and Shire Kelly Wiltshire and Stephen O'Neill



# Our Partnership

**Getabout**A to B in Aberdeen City and Shire

- Getabout Brand to promote Sustainable Travel in Region started in 2009
- Partners include: local authorities, NHS, Local universities and college.



















# **Promote Travelling By:**



- Walking
- Cycling
- Public transport
- Car Sharing

- Low Emission
   Vehicles such as
   Hydrogen and EV's
- Road Safety
- Travel Plans

#### **Pool Resources**



- Our Partnership works together to try and make best use of limited resources, time and budgets
- Try and get match funding Smarter Choices, Smarter Places etc
- Staff share expertise
- Different partners can offer different things
- Share event items such as gazebos, banners, promotional items, leaflets etc
- Use Getabout brand rather than individual partners logos on items
- Meet regularly to feel like a team
- We have a rotating Chair so no lead partner

# **Aberdeen City and Shire**



- City and Rural
- Coastal
- Mountains
- Diverse area

•Table 1: Population, Households and Area 2011

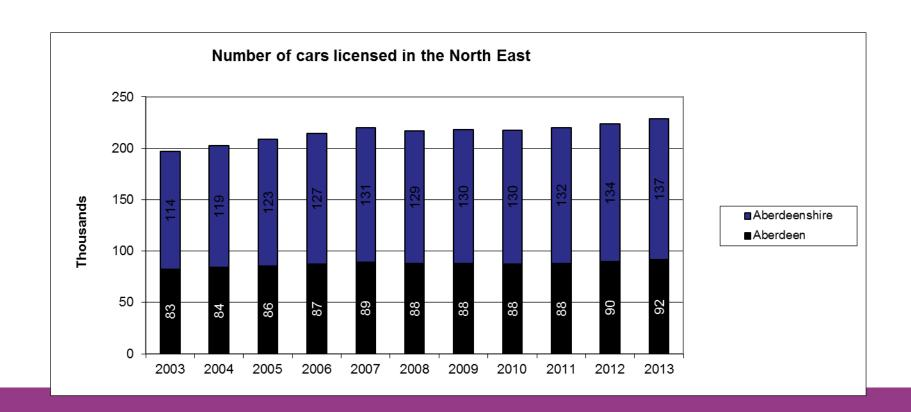
•Source: Scotland's Census 2011, National Records of Scotland

	Population	Number of households	Area (sq km)	Area (sq miles)
Aberdeen City	222,793	103,371	186	72
Aberdeenshire	252,973	104,714	,313	2,437
North East	475,766	208,085	6,499	2.509
SCOTLAND	5,295,403	2,372,222	77,925	30,087
NE as % of Scotland	8.98%	8.77%	8.34%	8.34%



#### **Car Ownership**

With 224,000 cars, the north east has more cars and vans than households, yet around a quarter of households do not have access to a vehicle.



# **Climate Change and Transport**



- The Climate Change (Scotland) Act set out the target of reducing CO2 emissions by 80% before 2050.
- Currently, transport accounts for 28% of total Scottish emissions.
- The largest contributor to transport emissions is the road sector, accounting for 9.4 MtCO2e in 2014 (73% of total transport emissions).
- Emissions from maritime transport are estimated to be 1.4 MtCO2e, or 11% of total transport emissions.
- Aviation emissions stood at 1.9 MtCO2e in 2014, or 15% of the total transport emissions. Of this, international aviation accounted for 63% of all aviation emissions.
- Rail accounted for 0.2 MtCO2e of transport emissions in 2014, or 1.3% of all transport emissions.

### **Started Small and Grew**



Started small - 2010 Newtonhill primary school Aberdeenshire, road closed all day and a children's circus was put in the road

 Aberdeen Beach 2013 - First non school road closed in partnership with local café's and businesses on the beach front

Greenbrae and Insch schools 2011 - Bike Bells, Competitions, art, food

Belmont Street and George Street 2012 - First try on a city street

Went in easy with 2 mainly pedestrian friendly streets but with van access, delivery issues and taxis

- Schoolhill 2013
- Schoolhill and Belmont Street 2014 -2016
- 2017 Union Street and Belmont Street
- 2018 cancelled on day due to high winds

#### Union Street 2017 +



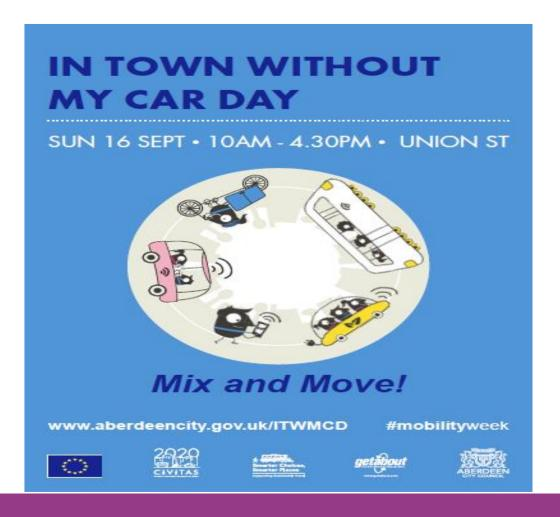
- Game changer
- Bus diversions
- Main thoroughfare closed between Union Terrace and Market Street.
- Street Entertainment, rides as well as promotional stands
- Now organised by City Events Team with input and funding from Getabout partnership

#### **Promotion 2014**





# 2018 Leaflets and window competities about Radio ads and bus back advertising





- 1 Zinwire
- 2 Cowheels
- 3 Carpool Karaoke
- 4 First Ald
- 5 Bungee Run 6 Get About
- 7 Aberdeenshire Council
- 8 Helter Skelter
- Bootcamp Obstacle Course
- 10 Tollets
- 11 Face Painter

- 12 Aberdeen University Student Association
- 13 Community Council Forum
- 14 ACC Recycle Team
- 15 Aberdeen Multicultural Society
- 16 Aberdeen Cycle Forum
- 17 Adventure Aberdeen Bike Roadshow
- 18 ACC Air Quality Team
- 19 Home Energy Scotland
- 20 Sustrans
- 21 Dr Blke
- 22 StageCoach

### **Key to Success**



- Forward Planning
- Engagement with Stakeholders
- Engagement with local businesses
- Partnership working as Getabout
- Marketing, Advertising and Promotion A Fun Day!
- Funding
- Getting help and advice with the important details Traffic Regulation orders, security, health and safety.....

# Why are we still doing this?



- City Centre Master Plan
- Air Quality Air Quality Management Zones and potential LEZ
- AWPR
- Rail Revolution
- Roads Hierarchy

#### Website and Social Media



- www.getabout.org.uk
- Twitter @get\_about
- Facebook @getabout.transport

#### Thank You!



- •Any Questions?
- Any queries please contact us on
- •kwiltshire@nestrans.org.uk or stoneill@aberdeencity.gov.uk